1813 Laurens Rd GREENVILLE, SC 29607

AVAILABLE SPACE +/- 4,788 SF ON +/-0.817 ACRES

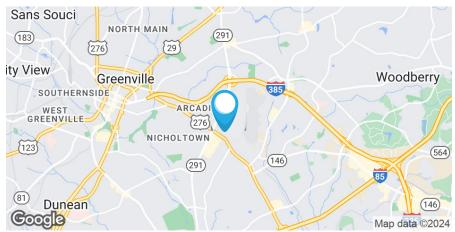
SALE PRICE: \$2,500,000

LAND LEASE RATE: \$4.70/SF NNN





1813 Laurens Rd GREENVILLE, SC 29607





OFFERING SUMMARY

Sale Price:	\$2,500,000
Land Lease Rate:	\$4.70 SF/yr (NNN)
Building Size:	+/-4,788 SF
Lot Size:	+/-0.817 Acres
Zoning:	MX-2 City of Greenville
Market:	Greenville/Spartanburg
Submarket:	Laurens Rd. Corridor

PROPERTY HIGHLIGHTS

- Fastly redeveloping Laurens Road Corridor
- 0.30 miles from Swamp Rabbit Trail
- Previously permitted plans available
- · Partially demo'd
- 2022 Traffic Count: 30,300 vpdffic Count: 30,300 vpd
- Greenville County Tax Map No. 0257000805400
- * Ask agent about lease rate for building



1813 Laurens Rd GREENVILLE, SC 29607

INTERIOR PHOTOS











1813 Laurens Rd GREENVILLE, SC 29607

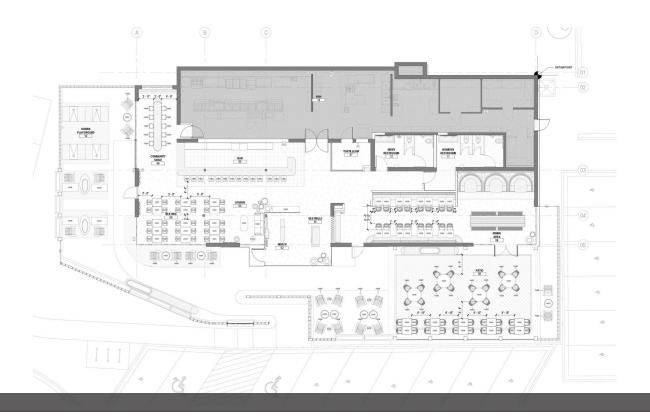
SWAMP RABBIT TRAIL MAP





1813 Laurens Rd GREENVILLE, SC 29607

PERMITTED FLOOR PLAN

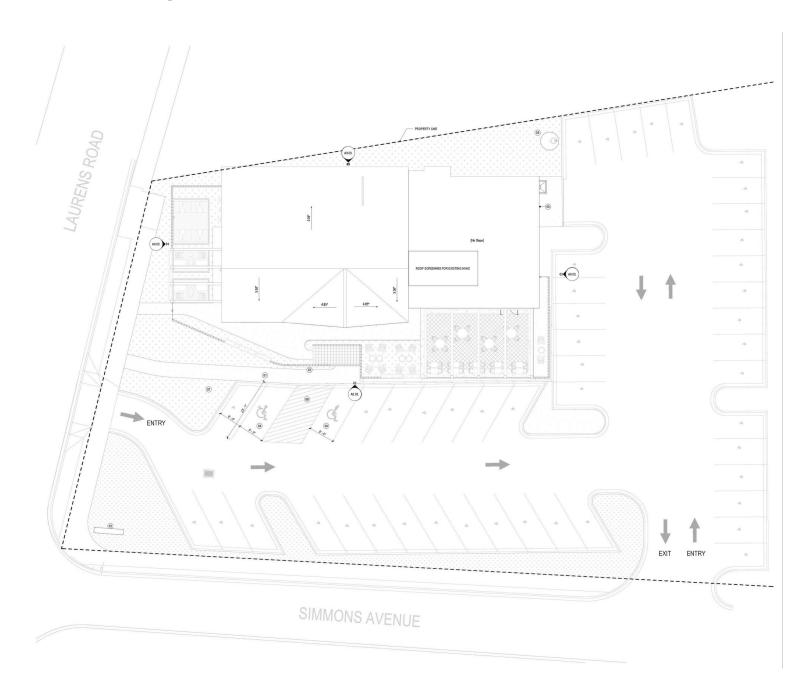


PROPOSED



1813 Laurens Rd GREENVILLE, SC 29607

PERMITTED SITE PLAN





1813 Laurens Rd GREENVILLE, SC 29607

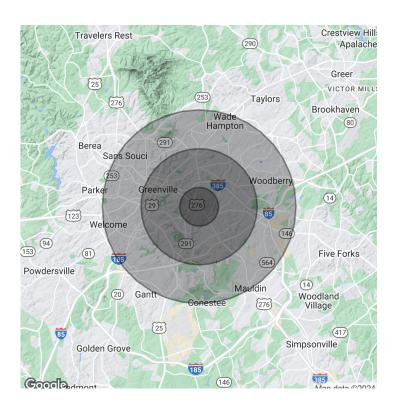
AERIAL MAP





1813 Laurens Rd GREENVILLE, SC 29607

DEMOGRAPHICS



POPULATION	1 MILE	3 MILES	5 MILES
Total Population	6,033	71,659	182,775
Average Age	38	40	40
Average Age (Male)	37	38	38
Average Age (Female)	40	41	41

HOUSEHOLDS & INCOME	IMILE	3 MILES	5 MILES
Total Households	2,935	33,407	79,916
# of Persons per HH	2.1	2.1	2.3
Average HH Income	\$94,140	\$115,184	\$99,333
Average House Value	\$390,560	\$506,440	\$397,919

Demographics data derived from AlphaMap

